Solies of 1 2 3 4 5 1 7 8 9 10 12 13. 14 15 11 17 18 19 20 21 22 23. 24 25. 26 27 29 29 Connectice	cut State Archives, RG 6, Certified Voting Records, Vol. 32. Image courtesy of the Connecticut State Library]
the Electors for	
Representatives in the 1 2 2 2 2 2 2 2 2 2 2 2 2 2 2 2 2 2 2	3231
Cling of the State	To the state of th
as returned to the Seather of the State of t	2000
Office April 1821 - 2 7 5 55 8 6 5: 5 95 1 4 4 4 4 4 4 8 6 6 6 9 8 6 6 6 8 8 6 6 6 8 8 6 6 6 8 8 6 6 6 8 8 6 6 6 8 8 6 6 6 6 8 8 6	4 m
	4. No.
Country of Hartford_	53.53
Hartford_	8
Hartford 160 166 162 166 162 160 154 2 4 8 5	6
	5 24
Bristol. 51 51 51 51 48 43 7	
Burlington 44 45 43 45 44 42 40 3.	
Canton 20 20 20 20 20 20 14 3 16 15 1 14 1 12 15	
East Hartford. 15 15 15 15 15 15 15 15 15 15	
East Windsor . 88 88 88 87 88 87 23	
Enfield. 9 9 6 8 6 7 9 12 3 1 1 1	
Farmington. 12 12 13 13 13 13 14 2 1 8	
Glastenbury. 97. 99 99 99 99 96 5. 3 5	00.54.25
Granby 32 38 37 38 36 35 30 7 10 4	
Hartland 11 11 11 11 11 11 11 11 11 11 11 11	
Marloorough 14 14 14 58 14 14 14 44 44 44	
Junsbury. 24 60 61 12 62 55 1 46	
Southington . 35 34 35 32 32 29 18 16	
Suffield 85 81 81 82 82 82 73. 3 4	
Wethersfield. 55 55 55 55 55 55 45	
Windsor 54 54 56 56 55 54 28 5 15 2	
916 962 957 1009 889 939 818 119 73 93 95 33 131 120 12 1 2 6 19 33 1 3 1 2 1 53 114	
916 912 957 1000 889 939 818 119 73 93 95 33 131 120 12 1 2 6 19 33 1 3 1 2 1 53 114	

[Connecticut State Archives, RG 6, Certified Voting Records, Vol 34.] Image courtesy of the Connecticut State Library] Nov. 1884 District District Aro. 3 New London Sounty Oventy/ Thew Loondon 949 1101 39 102-1 201 127 1 8 Mouvich 2214 141442 83 112 169 1 4 anterbury 145 132 2 Colchester 311 243 81 40 3 Bast Lyme 185 146 Castford 100 88 8 Franklin 82 54 Nampton 102 62 1 Drisword 278 160 30 5 Killingly 698 383 16 14 Groton Claimfield 427252 553 564 25 48 Solbanon 264 116 1 12 175 76 26 Loedyard 150 116 2 Sylnam 487 296 715 Lisbon Scytland 83 52 4 3 60 78 1 Sterling 100 98 3 8 Lagre 125 104 10 Montville 269 242 8 4 Shompson 343 144 1 14 north Stonington 264 166 6 Windham 788 602 1 34 Woodstock 359 165 15 Ola Lyone 119 146 Preston 281 315 3 4 4131268639143 Salem 66 54 Sprague 135 98 37 Storington 403 680 650 Voluntoun 139 56 17 1 Haterford. 204 286 17 7469 6572216378 11700 9258255521

Less for months of the second	[Connecticut State Archives, RG 6, Certified Voting Records, Vol 34.] Image courtesy of the Connecticut State Library]
Nov 1884 8 11 11 11 11 11 11 11 11 11 11 11 11 1	Mov. 1884.
Mistrice & State of S	District 3 3 8 3 8 3 8
Mr H.	North & Barrell
Fairfield & State of the State	Titeblical & Salar A
County	Lounty.
Bridge port 3745 3306 56 52 1 1	Litehfuen 409 306 9
Farificial 401 403 20	Parkhamsteer 138 160 11 2
Pethel 302 381 7 6	Gethlehem 70 102
Prookfield 140 119	Fridgewater 122 41 2
Danbuy 1456 1348 56 82	Canaan 155 118 11
Darien 200218 1	Polebrook) 113 106 6
Eastm 120 134 3	Coenwale 221 125 12
Greenwich 808 804 12-3	Hoshen 111 92 1 8
Huntington 301 364 1 13	Harwinton 47 138 15
Monde 116 150 10	Kent 195 144 6
New Canaan 262310 214	Mours . 86 64 4 New Haufon 234329 16
New Fairfield 106 79 2	New Milford 581 392 10
	North Canaen 214 120 28
Rowalk 1319 1603 29 144 1	norfolk 113 187 13
Reading 139 184 2- Ridgefried 199 310 11	Bymouth 235 230 11 7
Andgefied 199310 1 1 Sheiman 78 112 4	Rosbury 126 116 1
Stanford 11741190 922	Salesbury 491 295 3 1
Stratzora 451540 2 6	Sharon 327227
Frumbull 179 158 17	Thomaster 239 432-15-18
Weston 110 95 1	Forington 283 635 4 2
West-port 437273 9 4 2	Marien 47 88 1
Wilton 198210 5	Mashrigton 214 184 6
12789125131904001112	: Matertown 185 246 3
1278912503190400 1 1 2 5732 5790 108 202 18521 18373298 602	Minchester 573 635 65 25
	: Woodbury. 175 242-426
	57375790 108 202 7 2 81,11,11 51,10 108 202 7 2

[Connecticut State Archives, RG 6, Certified Voting Records, Vol 34.] We the undersigned having canvaised the Returne of the presiding officers of the Clective meetings in Nowns Districted of This State hereby declaw the following hamed person Selected months " 2 Scharles I. Mochece" " 3 John J. Wait " 4 Edward It. Seymour. Develop Secretary of State
Alfred Repodrich Treasurer

AMUKANOW Comptroller

Acov 1886. Offer Chamber State of the Control of of the C	Mov 1886 District No. 1.
Martford Oo.	Tolland lo.
Nauford 41844495720115	Folland 116 142 8
Avon 108 111 8 7	Andover 55 58 5
Berlin 214 268 232	Bolton 51 67 6
Bloomfield 138 187 16 1	Columbia 80 83 3
Bristol 628 667 158	Coventry 180 202 30
Buslington 92 141 4	Ellington 115 161 1 12
Canton 273 241 14	Nebron 143 99 9
East Granby 82 95 1	Mansfield 197 123 29
Cast Harford 375 379 15 2	Somers) 152 113 4
East Mindsor 252 279 18 10	Stafford 301 368 55
Englield 609 455 158	Union 38 47 9
Jamington 347 311 17 3	Vernon 676 577 97 81
Glastonbury 387 398 422	Willington 116 59 10
Granby 197 150 2	2240203998261
Hartland 78 74 2	
Manchester 546 479 29 68	
Marlborough 41 37 2	
New Butain 1317 16.88 5100	
Revington 98 88 5	
Hainville 210 199 31	
Rocky Mill 93 139 15	
Dimsbury 215 186 236	
Southington 541 536 7953	
South Mendson 162-187 12	
Ouffield 352-255 22	
Wether Wilds 210 82 H	
Windler 222 22	
Methersfield 215 119 3 1 Mindsor Locks 162 291 211	
12308 12859280727 4 2 1 1	
12000 1200 121 4 2 1	[Connecticut State Archives, RG 6, Certified Voting Records, Vol 34.]
	Image courtesy of the Connecticut State Library]

3 2 3 3	3633
The state of the s	A ind Si of the
Nov. 1886 9 8 30 2	Nov 1886 District
District 3 3 3 3 3 3	District & S. S. S.
No. 2 3 2 3 3 3	No 2. 3 3 3 3 3
Ca last as 2	By Bylog
New Havenbo	Middlesex Co.
New Havery 5255 7090 457 326 12	Middletown 880 102480 73
Beacon Falls 43 31 35	Maddam 229 261 20
Sechany 24 90 3 4	Chatham 172 209 41
Granfold 295 378 23 8	Ohester 157 95 26
	Olinton 170 139 20
Derby 1339 1111 10253	Cromwell : 170 172 2
East Staven 115 106 1 2	Durham 111 97 7
Juilford 315 220 656	East Naddam 316 176 20 19 Esset 244 234 37
Manden 288 267 419 Madison 198 95 6	Killingworth 51 96 17
Meriden 1620 1791 306 186	Widdlefield 106 46 1836
	Old Saybrook 139 106 6
Milford 327 413 220	Cottand 354 224 219
Naugatuek 223 239,386 12	Daybrook , 187 78 24
North Branford 107 78 1	West brook 106 65 16
north Sparen 145 81 358	33923021-120363
Orange 372323227	
Oxford 80 113 g	
Rospect 65 39 3	
Deymour 244 283 9 H2	
Walling ford 393 508 32	
Matelbury, 1986 1989 17272	
Molcott 59 36	
Moodbridge 98 59 19	
1401015708157997312	
	[Connecticut State Archives, RG 6, Certified Voting Records, Vol 34.] Image courtesy of the Connecticut State Library]

	3 3 3 1 3
A road St told 18 3	Nouve 1886 A DE B
Nov 1886 7 3 3 3	1 1100 1100 1 1 1 1 1 1 1 1 1 1 1 1 1 1
District 3 3 3 3	District 3 3 3 3 3 3 3 3 3 3 3 3 3 3 3 3 3 3 3
203 3 3 3 3 3	Mas. St. Carle As St. A. S. S.
	The state of the s
New Dondon Co	Mindham Co.
New London 890 844182	Brooklyn 147 111 23
Nauvich 16821411138 7	Shford 77 138 17
Soznah 80 64 4	Cariterbury 109 154 3
Colchecter 303 239 23 East Lynne 179 146 16	Shaplind 62 57 6 Bartford 83 78 11
Franklin 70 53 3	Nampton 79 55 4
Trisured 214 204 15 3	Kellingly 563 304 47 1
Groton 439 488 69	Clainfield 305 254 13
Schanon 181 106 38	Gomfret 144 72-17
Sedyard 104 116 21	Outnam 379 279 32 26
Lighon 48 84 3	Scotland 58 45 14
Lyme 101 97 17	Sterling 116 69 11
Mantville 259 246 9	Nompson 231 181 9
North Storington 219 182	Mindham 642 63879 Noodstrex 263 104 33
Old Lyme 69 136 7	3258 2539 319 1 2 6
Treston 208 293 12- 1 Scalend 72 50 6	
Sprague 131 113 4	
Stonington 545 667 88	
1 Columbourn 122 67 7	
Materford 185 243 83	
6108 6179 747 7 3 1	
	[Connecticut State Archives, RG 6, Certified Voting Records, Vol 34.] Image courtesy of the Connecticut State Library]

Mile of Brands Manchester Able of Strangs of Blue of Brands Manchester Able of Brands of Blue of Brands of Blue of Brands of B	Most 1886 Miles Granger Miles Gran
Fairfield 60 Bridgeport 26412932412-120 Danbury 1162-125951161 Bethel 343 382 30 Broodfield 108 115 - 3 Danien 184 199 5	Ditchfield & 274 362 39 1 Barkhamsted 120 134 2 9 Bethlehem 90 69 Bridgewater 42 100 3 Canaan 88 105 18
Easton 119 84 4 Tairfield 322 355 15 Greenwich 752 670 11 1 Muntington 350 237,4820 Monwe. 130 122 7 7 New Canaan 312 263 230 New Pairfield 56 104 4	Dolebrook 91 120 8 1 brownwall 73 211 21 Broshen 80 98 4 9 Hawinton 109 52 21 New Maris 52 76 8 1 New Mariford 276 230 20
Mewtown 189 570 2 Nowaek 1450 1210 2145 Gedding 181 128 1 Gidgefield 316 155 1 Sherman 113 56 6 Stamford 1080 1008 57 Straiford 464 369 37 39	New Milford 344 533 18 North Canaan 119 201 2 2 North Canaan 119 201 2 2 North Canaan 119 201 2 North Canaan 119 201 2 North Canaan 169 80 16 Olymouth 224 145 25 26 Gorbury 110 122 1 Salisbury 250 462 4 Sharon 189 279 5
Frankall 157 177 7 Weston 111 94 6 Westfrort 264310 11 Willow 219 172 10 11017 10857559695 1 1 3	Thomaston 325 168 8234 Tonington 516 341 31 Warrens 62 78 2 Mashington 193 181 9 Matertown 221 172 18 5 Winchester 576 622 34
	Moodbury 187 186 41 4897 5381 129387 210 12 9 [Connecticut State Archives, RG 6, Certified Voting Records, Vol 34.] Image courtesy of the Connecticut State Library]

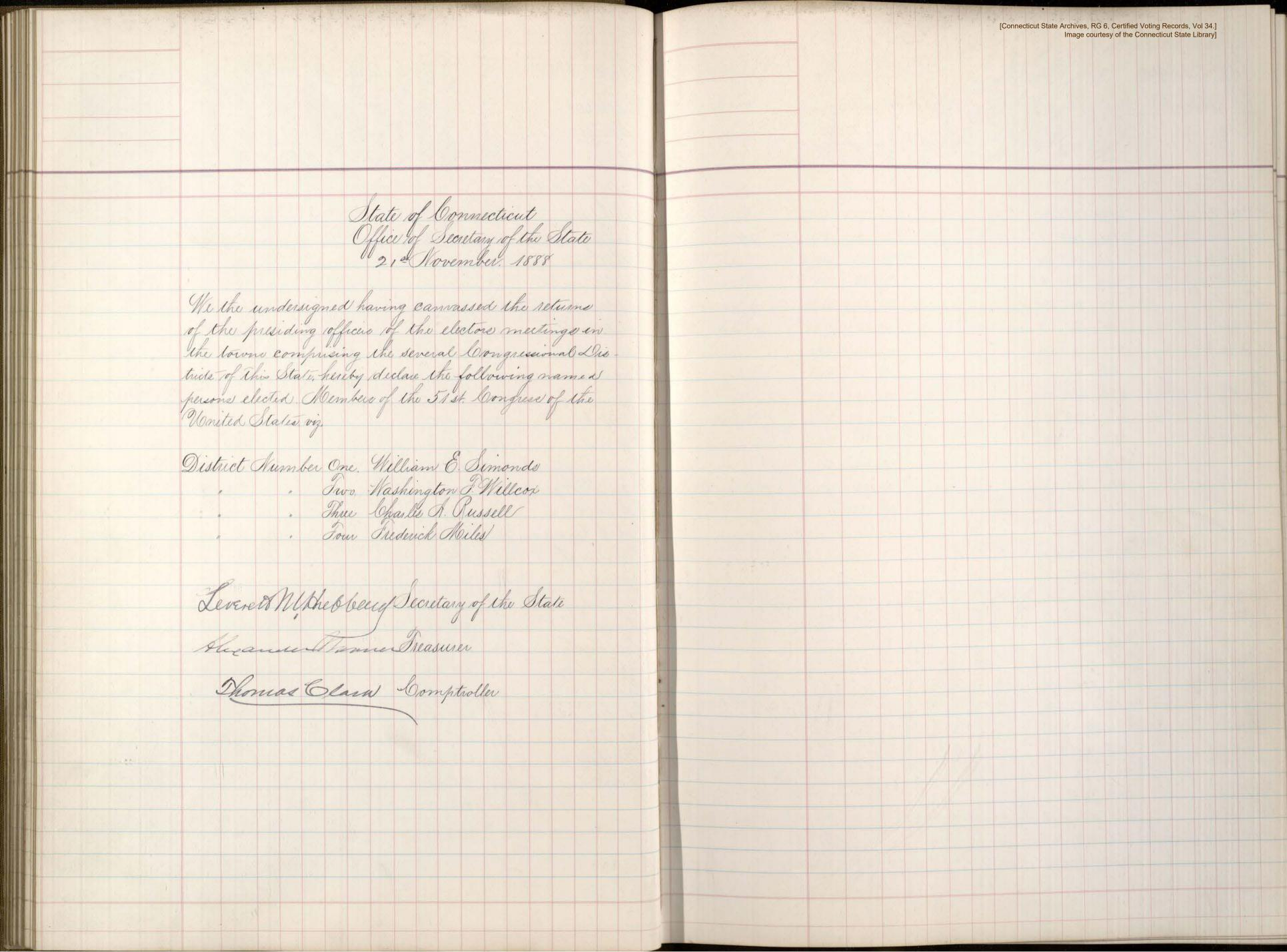
State of Connecticut Office of Secretary of State My the undersigned having canvassed the returns of the presiding officers of Compyeing the serve Congressional Districts of this State hereby declared the Gollowing named Jumen Sected Members of the 50 ch. Congress of the United States viz: Dietret Number One. Nobert J. Vance "The Carlos French" "Three Charles of Gusulle "Tour Miles J. Granger Decretary of State Valentine B. Chamberlain Freasurer LI mens on Comptroller [Connecticut State Archives, RG 6, Certified Voting Records, Vol 34.] Image courtesy of the Connecticut State Library]

[Connecticut State Archives, RG 6, Certified Voting Records, Vol 34.] Nov. 1888 Nov 1888 District District Tolland Co. Martford Co. hallord, Tolland 136 129 13 31157 5706 131 16 Andover 62 51 2 avole. 119 137 5 57 64 4 Dulin Sollow 144 285 22 1 dumbia Sloomfuld 86 92 6 150 202 10 Dustol coventry 232 213 18 747 756 65 Sulington Ellington 185 176 18 100 163 4 Nebeon 148 108 14 Carton 316 243 8 Mansfield 254 135 28 Fast Granby 87 110 2 Cast Startford 496 416 15 1 Somes 146 125 13 Cat Windsor 324 309 8 Stafford 412 430 49 Union Consuld 60 52 9 714 549 71 Tamington 333 347 13 anow 832 762 43 Glaston burg Willington 135 73 5 442 451 24 4 Tranks 1 2725 2430 224 196 149 12 Natidad 95 71 3 Hancheder 778 555 58 1 Parlborough 36 51 2 Hew Britain 1687 1908 118 3 navington 100 98 6 Stainville 272 190 30 Rocky Hill 116 131 2 Simsbury 242 141 26 Douthington you 614 31 South Windsor 194 196 17 Sufulde 413 328 18 1 West Harford 281 119 2 Hubersticked 250 138 2 Mindsor Gocks 200 299 6 331 315 41 6 15830 150/2758 33 1 1 2 1 1 1 Would 15536 15 012 755 83 1 1 2 1 1 1 2725 2420 224

	3 10 2 10 3		3 .3 .3	[Connecticut State Archives, RG 6, Certified Voting Records, Vol 34.] Image courtesy of the Connecticut State Library]
Nov. 1888		Nov. 1888	The state of the s	
District		District	the Comment	
No. 2.		No 2	12 18 19	
MAU, W.		010 2	Jan Jan H	
New Havenbo		Moiddlesex Co.	0 11 4	
1 12	81 9625272 12	Middletown		
	12 31 4	Section of the second	260 273 3	
7.0	2 94 3	Chatham		
	5 474 14	9 9	176 110 27	
	5 232 20	0.0 2	227 125 10	
Derby 166	1 1612 44	0	234 171 2	
		Durham		
Suitford 36	5 271 48	Carl Saddan		
	4 350 26	Essex	314 227 25	
	F 148 11	Killingword	ho 66 104 9	
Mouden 230	7 2435 102 1 1 1	Middlefield	A	
Middlebury y	0 44 14	Old Saybrook	1162 137 3	
Milford 41	6 1140 12 3	Cortland		
Naturatuck 62	4 505 26	Day brook		
North Branford 11	9 95 6	Westbrook .	125 104 12	
North Staven 20	4 107 153	Marine State of the State of th	4379 3573 246 2	
Canal 4.	77 370 20 1	Maria Contract		
Calord 10	1 113 7			
	12 36 6			
	7 235 26			
CIT OF A	8 1.9.2 4			
THE SERVICE	(1 690 33			
	19 3111 120 3			
	(1. 44 3			
Goodbudge 12	2 64 8			
		100		
	14 3 4 4 5 1 1 1 1 1 1 1 1 1 1 1 1 1 1 1 1 1	1		
建 研修	5 / 25 a m 1			
Det.		E.	15 15 15 16 A	

The state of the s	[Connecticut State Archives, RG 6, Certified Voting Records, Vol 34.] Image courtesy of the Connecticut State Library]
Nov. 1888 3 5 6 3 3	Nov. 1888 3 2 2 3
District 3 7 8 8	District 3 3 3
No. 3.	No. 3. 3 3 3 3 3 3 3 3 3 3 3 3 3 3 3 3 3
of the first	The first of the second of the
New Loondon Co	Windham Co.
New Loondon 1179 1306 141	Brooklyn 163 163 19
Nouvich 2166 2213 86	Ashford 109 130 12
Bozrah 93 120	Canterbury 112 140 13
Colchester 298 266 16	Chaplin 80 63 4
Oget Lorgone 216 184 19	Eastford 90 79 8
Franklin 81 56 8	Stampton 86 67 4
Guerold 279 262 6	Rainfield 413 302 12
Lebanon 239 130 30	Pomfret 174 78 18
Loldyard 114 140 9	Putnam 531 415 28
Lisbon 54 84 3	Scotland 72 46 16
Loyane 132 107 9	Sterling 117 92 10
Montville 267 302 9 2 1	Thompson 369 219 10 Windham 799 776 68 1
North Stonington 238 143 2	Hindham 799 776 68 1
Old Doyane 102 158 7	Soorstock 329 153 34
Theston 274 338 12	41363.197297 1 Lust 3197
Jalem 83 56 2	
Sprague 84 118 5	
Stonington 683 794 89 Voluntown 149 61	
Waterford. 240 311 46	
7574 7765 551 2 1	
Mindlean 4136 3197	
1171010952	
	4136 3497 297 /
11 10 H88 10 1	36 76 6

manni manni	[Connecticut State Archives, RG 6, Certified Voting Records, Vol 34.] Image courtesy of the Connecticut State Library]
Nov. 1888 3 2 2 2 2 2 2 2 2 2 2 2 2 2 2 2 2 2	Nov. 1888 4 933 4 1
District & F. J. J.	District 9 3 3 3 3
No. 4 Coping Coping 4 ON	No. 4 3 3 3 6 5
18 0 10 de	1 2 6 6 1 6 3
Jainfield Co.	Ditchfuld Co.
Bridgeport 4207, 4829 89 27 1	Ditchfield 291 my 28
Loanberry 1936 1891 151	Carlhameted 182 124 2
Sethel 442 296 16	Bethlehem 87 68 8
Brookfield 119 128 1	Bridgewater 43 121 6
Lasila 238 249 2	Carlaan 123 130 21
Caston 138 98 5	(cylebrook) - 99 126 3
Jacifield 400 424 20	- Carnyall 135 171 22
Greenwich 833 942 23	Duchen 95 184 11
Auntington 444 318 41	Marwondon 123 81 37
Men Canaan 316 266 31	Nolnt 160 161 12
New Pairfield 70 95 3	Maris 58 97 6 New Harford 311 234 13
Newtown 215 613 5	New Milford 466 608 10
Nouvack) 1952 1580 128	Narxogk 206 97 15
Redding 193 133 2	Nouth Canaan 162 219 6
Ridgefiller 311 190 2	Hymouth 240 212 50 1
Shirinan 108 78 3	Roybury 120 181 3
Stanford 1517 1475 60	Saliebury 339 413 7 1
Stratford 619 1511 14	Sparon 242 306 6
Trumball 152 174 8	Throneston 1134 268 215 1
Meston 116 82 9	dorungton 665 412 33
Mastfront 301 476 12	Hanen 77 58 3
Willow 213 189 10	Mashington 188 201 13
149651517464927 1 1	Watertown 257 215 21
14965 8994 499 27 1 1 1	Ninchester 719 633 42-
7. F.(P) E.(3. P) 1/1	
	6038 5803 447 / /
Margaret Constant	Tark to the second of the seco
21463 20977	



	and the second of the second o		nonde ig ilee	[Connecticut State Archives, RG 6, Certified Voting Records, Vol 34.] Image courtesy of the Connecticut State Library]
Nov. 1890	So The Birth	Nov. 1890.	10. 200.	
District		District	und of	
No. 1.		No 1.	Wille Samu	
Harrford Co.		Tolland Co.		
Sauford	4290 5402 141	Tolland 11	12 129 10	
Avon	101 143 1	Andover 5	2 41 5	
20	246 243 14	Bolton 4	14 62 10	
Bloomfield		Columbia 8	3 86 6	
Bristol	749 741 40 1		16 198 18	
Builington			1 17511	
Canton	301 220 10	Section 13	32 85 7	
Cast Granby	83 91 1	Mansfuld 10	69 162 18	
Cast-Hartford	372 438 12	Somess 1	60 108 6	
East Mindson	281 276 15		78 37237	
Enfield	382 503 49	Union 4	45 6	
Jamineton_		220	01 793 36	
Hastonburg	425 322-27	Willington 11	16 66 6	
Granby	184 111 10	2 50	269 2322 145	
Martland	75 59 1			
Manchester				
Marlborough				
New Britain				
Mercinaton	88 93 7			
Mainville	218 206 20			
Ochy Kill	83 130 1			
Dinsburg	240 125 19			
Douthington				
Gouth I inds				
Sufficield	363 274 20			
Mest Harryona				
Wellnessield	262-126			
- hundso	326 276 35			
Hindson Dock	2/184 298 6			
	13/89/3873643 2 45 1 1			

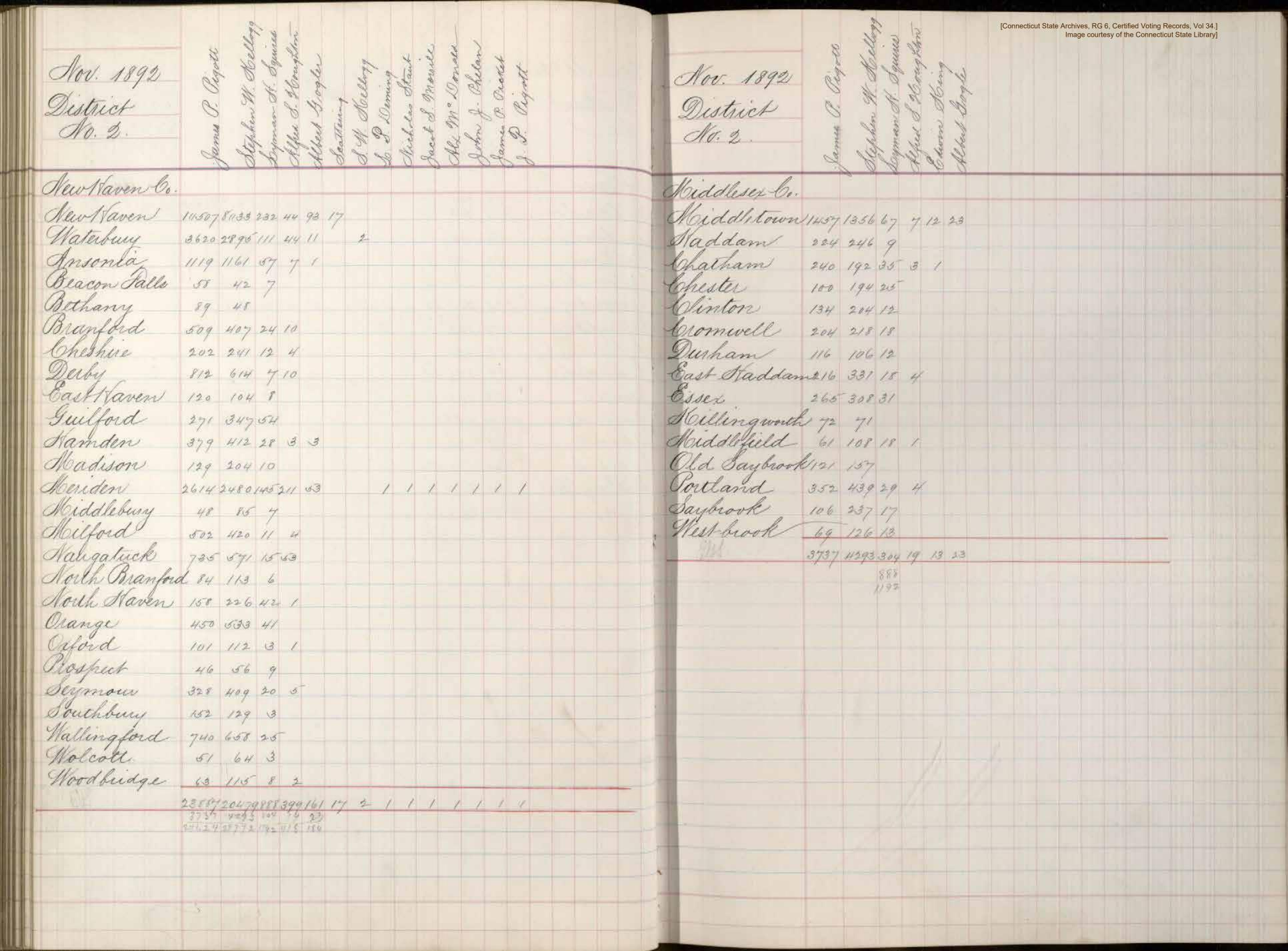
Mand	[Connecticut State Archives, RG 6, Certified Voting Records, Vol 34.] Image courtesy of the Connecticut State Library]
Nov. 1890 2 3 3 3 3 3 3	District District No. 2.
District & & & & & & & & & & & & & & & & & & &	District 3 3
No. 2 Santa Prime of the Contraction of the Contrac	No. 2. is in the
What a R &	11. 11. 1 S. 11. 10.
New Staven Co	Moiddlesex Co
New Staven 6366 8750 194 15	Middletown 1044 1260 60
Waterbury 2124 2742 46	Staddam 256 200 6
Ansonla 949 97740	Chatham 168 23633
Deacon Talls 43 32 7	Chester 162 89 25
Bethany 29 87 1	Olinton 186 111 12
Branford 338 461 11	Cromwell 178 191 4
Cheshire 216 203 14	Durham 112 96 12
Derby 495 716 8 East Naven 111 104 7	East Maddam 253 214 13
East Naven 111 104 7	Essex 27223827
Guilford 296 193 44	Hillingworth 51 72
Stamden 316 310 18	Middlefield 102 57 19
Madison 189 113 7	Old Saybrook 147 102 1
Meriden 1935 25112 130	Sotland 429 22510
Meddlebury 63 42 13	Saybook 181 88 15
Mailford 379 443 9	Nestbrook 102 42 18
Nangatuck 370 640 32	36433251 255
North Branford 106 76 8	
North Naven 213 124 38	
Prange 435 399 19 1	
Oxford 99 88 3	
Prospect 51 39 8	
Seymour 356 263 28	
Southbury 123 118 2	
Wallingford 44259718	
Wolcott 50 351	
Noodbridge 99 648	
16193 20116 414 15 1	

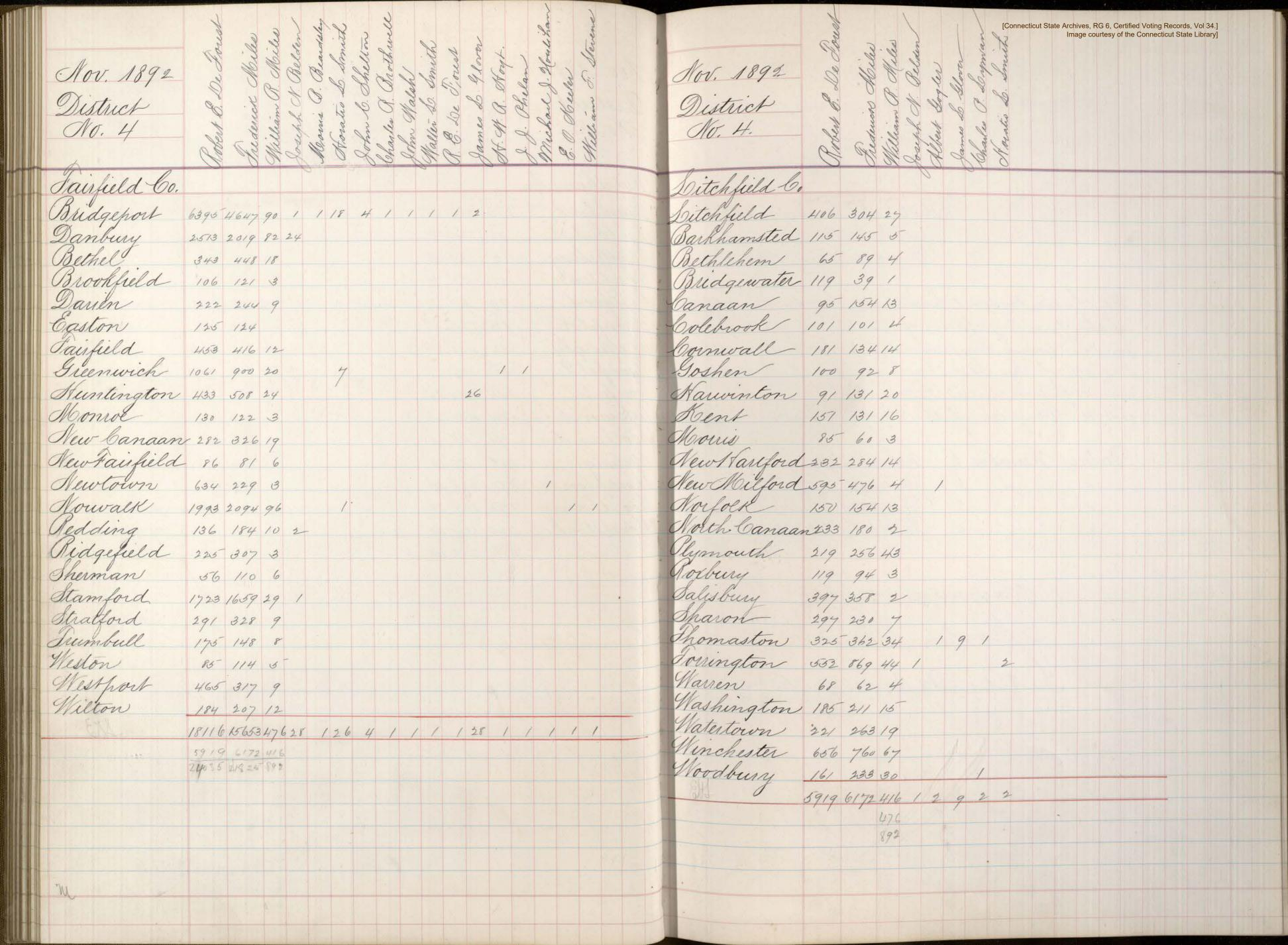
The second secon	[Connecticut State Archives, RG 6, Certified Voting Records, Vol 34.] Image courtesy of the Connecticut State Library]
Nov. 1890 3 3 3	Nov. 1890 3 33
D: + 1 2 3 4 3	
District man of the state of th	District on in the second of t
010, 0, 3 3 3 3 3 s	010.0.
	Windham Co.
New Dondon Co.	
New Dondon 1140 1073 107 2	Brooklyn 153 150 18
Rowich 2085 2025 61	Ashford 98 125 4 Canterbury 88 133 18
Boznah 88 106 4 Colchester 294 271 11	Canterbury 88 133 18 Ishaplin 58 63 4
East Dyme 211 172 22	Eastford 85 59 7
Thanklin 67 53 5	Hampton 85 70 5
Griswold 251 242 7	Willingly 547 37129
Groton 494 576 40	Plainfilld 399 271 4
Debanoe 193 128 30	Tomfret 132 61 8
Loedyard 103 119 6	Julnam 511 332 12
Lisbon 41 58 3.	Scotland 72 43 7
Dame 104 86 3	Sterling 114 96 6
Montville 246 268 4	Thompson 287 176 6 1
North Stonington 212 126 3	Mindham 751 733 80
Old Dyme 120 116 4	Woodstock 293 105 17
Treston 274 290 7	3673 2788 225 1
Salem 76 53 3	
Sprague 63 81 9	
Stoninaton 502 631 96	
Voluntown 106 84	
Materford 198 264 445	
6868 6761 470 2	

Jacklet bo. But graped say urgger 1 1 Destrict 10 10 10 10 10 10 10 10 10 10 10 10 10	Aov. 1890 District No. 4	Rederick Miles Ordert E. De Galdwin Dyaman D. Baldwin Robert B. Clarken Rosay M. Dongstaff Got. De Frest	[Connecticut State Archives, RG 6, Certified Voting Records, Vol 34.] Image courtesy of the Connecticut State Library] Acr. 1890 Quatricl Acr. 4890 Ac
	Bridgeport Danbury Bethel Brookfield Darien Easton Fairfield Greenwich Auntington Monroe New Gairfield Newtown Sowalk Pedding Ridgefield Sherman Stamford Stamford Stamford Meston Mestport	1652 1796111 H31 257 9 90 129 2 230 204 123 112 4 314 338 18 719 749 29 393 266 38 101 132 5 101 132 5 102 83 83 3 192 622 3 1635 1570 70 170 127 3 290 167 111 60 6 1330 1403 44 281 221 107 153 4 98 80 3 191 352 5 179 167 8	Buthlehm 89 55 8 Budgewater 41 98 2 Canaan 128 101 12 Colebrook 93 97 4 Cornwall 122 138 16 Geshen 80 90 5 Nauvinton 112 76 15 Nent 146 130 11 Morris 51 93 1 Lew Melford 389 523 5 Norfolk 147 120 11 North Canaan 146 183 2 Clymouth 198 189 44 Porhery 110 113 3 Salisbury 312 349 2 Sharort 198 271 3 Shomaston 311 300 26 Jouington 692 448 24 Varint 51 70 3 Varinty 123 172 23 Vinchester 100 62 34 Varinthester 100 62 34 Vinchester 100 62 34 Vinchester 100 62 34

[Connecticut State Archives, RG 6, Certified Voting Records, Vol 34.] Image courtesy of the Connecticut State Library] State of Connecticut Office of Secretary We the undersigned having carrassed the returns of the presiding officers of the electors meetings in the Town comprising the several Congressional Districts of this State, hereby declare the following named persons elected Members of the 52 nd Congress of the Vonited States Soewis Sperry, Washington & Willcox. District No. 1. Charles of Russell! Robert E. De Forest A. Jay Walsh, Secretary Throsolomy Treasum holothight Competedler

The state of the s	[Connecticut State Archives, RG 6, Certified Voting Records, Vol 34.] Image courtesy of the Connecticut State Library]			
Nov. 1892 3 8 3 8 3 8 5 14 5	Nov. 1892 3 3 3 3			
	District 3 3 3			
District District	No. 1. 3 3 3 3 3			
14 20 July 3 2 2 2 2 11, 00 14 9 2 2	The second secon			
Startford Co	Tolland br			
Harlford 65415364188524621	Tolland 148 109 9			
Avon 146 122 45	Andover 41 65 2			
Berlin 297 286 18	Bolton 72 49 8			
Bloomfield 190 125 8	Columbia 81 88 6			
Bristol 893 843 59 64 2	Loventry 229 217 16			
Builington 166 90 1 4	Ellington 177 159 8 3			
Canton 266 304 20	Albron 93 135 1			
East Granby 93 98	Mansfuld 189 20629			
East Hartford 515 509 15 32	Domers 133 169 5			
Cast Windson 293 343 14	Stafford 460 HER 17			
Opfield 532 707 55 1 1	Whion 59 46 5			
Tarmington 362 329 12 17 2 1	Olmon 830 860 42 45			
Glastonbury 373 43426 8	Willington 73 117 6 1			
Granby 13.5 191 14	2583 2657 184 1 48			
Martland 63 92 2	1000			
Manchester 579 879 57 35				
Marlborough 60 39 3				
New Gritain 2276 1840 176 8 11 1				
Newington 106 90 8 Plainville 208 257 35				
Grocky Hill 121 112 6				
Simsbury 160 260 22				
Louthington 614 687 38 2				
South Windsor 199 211 13 2				
Suffield 317 467 14 1				
West Tartford 125 281 18 1				
Wetherstella 149 284 3				
Mindeor 330 388 34 1 Windson Lovekel 334 216 5 1				
Wydsor Dovekel 334 216 5 1				
16483 15848 868221 60 2 1 1 2 1 1 2				
79061 MET NEWA 223 148				





[Connecticut State Archives, RG 6, Certified Voting Records, Vol 34.] State of Connecticut Office of the Secretary We the undersigned having canvassed the returne in the lower comprising the several Congressional Districts of this State, hereby declare the following manner forward elected Representatives in the 53 rd. Congress of the Worited States District Number 1. Dewis Sperry 2 James P. Pigott 3 Charles A. Russell 4 Robert E. De Forest Blow New J Treasurer Pricholas Stant Comptroller