Soties of 1 2 3 4 5 1 7 8 9 10		ves, RG 6, Certified Voting Records, Vol. 32. courtesy of the Connecticut State Library]
the Electors for	2 2 2 2 2 2 2 2 2 2 2 2 2 2 2 2 2 2 2	
Representatives in the	TETE OF THE THE WAY THE STATE OF THE STATE O	The state of the s
United States	Seth O Staple on Staple Shanles Denis Son Staple on Staple on Staple on Staple on Stand Made on Stand of Staple of Son of Monday Stand of	
as returned to the Secretary	Sennal Sommer Stander	
Office April 1821 - 5 20 5 05 8 6 5: 05 95	2 6 2 2 2 2 2 2 2 2 2 2 2 2 2 2 2 2 2 2	
County of Hartford_	33.53.53	
Hartford		
Hartford 160 166 162 166 162 160 154 2 4 8	5 2 1 1 1 1 1 1 1	
Berlin bo ho ho ho ho ho 39 13 1	1 1 24	
Bristol 51 51 51 51 48 43 7	1 53 53 53 53	
Burlington 44 45 43 45 44 42 40 3		
Canton 20 20 20 20 20 20 14 3 10	15 1 14 1 12 15 14	
Cast Hartford . 15 15 15 15 15 57 7	4 3	
East Windsor . 88 88 88 88 87 88 87 23		
Enfield. 9 9 6 8 1 7 9 12 3		
Farmington . 12 12 13 13 13 8 10 12 6	14 13 14 2 1 8	
Glastenbury . 97. 99 99 99 99 99 95 5. 3	5 5 5 12 100.54.25	
Granby 32 38 37 38 36 35 30 7. 10	4 2 3 3 4 5 1	
Hartland 11 11 11 11 11 11 6. 3	1 2 2 2 2 2 2 2 2 2 2 2 2 2 2 2 2 2 2 2	
Marloorough 14 14 14 58 14 14 14. 44	44 44 44	
Simsbury 24 60 61 12 62 62 55 1 40	20 10 10 10 10 10 10 10 10 10 10 10 10 10	
Southington . 35 34 35 32 32 29 18 16	1 - 12 pt 23 22 23 23 23 24 2 2 2 2 2 2 2 2 2 2 2	
Suffield 85 81 81 82 82 82 73. 3	1 2 2 2 2 2 2 2 2 2 2 2 2 2 2 2 2 2 2 2	
Wethersfield . 55 55 55 55 55 45	16 16 16 20 20 20 16 20 16 20	
Windsor 54 54 56 56 55 54 28 5 15 2	10 20 10 20 20 10 10 10 10 10 10 10 10 10 10 10 10 10	
916 962 957 1009 889 939 818 119 73 93	95 33 131 120 12 1 2 6 19 33 1 3 1 2 .1. 53 114	
916 9 2 057 1000 889 039 818 118 -73 03	05 33 131 120 12 1 2 6 19 33 1 3 1 2 1 53 114	
1 1 1 1 1 1 1 1 1 1 1 1 1 1 1 1 1 1 1 1		
	2.	
	tek	

	Fig. E.	[Connecticut State Archives, RG 6, Certified Voting Records, Vol 34.] Image courtesy of the Connecticut State Library]
Nov 1884 1 36 1 1 1 1 1	Now 1884 I Dill	
	District	
Dustrict 3 33 33 3	1104 65 61 60 61	
1102 3 3 3 3 3 3 3 3 3 3 3 3 3 3 3 3 3 3 3	No2 3 33	
New Hoaven & K & Bill & B	Middleser 3 88	
Dounty.	County.	
New Hayen 8873 6357 149 73 1 2	Middletour 1246 1089 72-74	
Heaven Falls 18 62-30	Naddam 283 251 4 4	
Bethany 108 39 9 1	Shytham 206 190 7 43	
Quanford 409 333 14-3	Chester 88 198 2 6	
Cheshin 326 214 25	Olinton 144 205 2 4	
Derby 13861480 13 15	Gromerzell 151 213 3	
Last Haven 115 143 2 1	10 yrham 100 112 2	
Turlford 271 341 133	Shat Haddam 1249 357 2574	
	Desert 241298 10	
Madison/ 142-225 6	A Cillingworth 108 69	
Morridan/ 1968 1972-143-50 1	middle field 63 115 1 22	
Mondalebury 41 79 17	Old Saybon 112 105 2	
Moilford 459 380 216	Wortland 27537217	
Mangatuck 424367 160 4	Saybrook) 16 229 3 7	
Arth Chanford 98 122 1	West brown 86 124 1 13	
North Haven 131 192 29	34383977118212	
Change 322-381 6 4		
Gford 124 111 1 Georgeet 46 65 5		
Southbury 142 160 4		
Malling for 615 449 413 Materbury 2546 3286 52-16		
Notarto 53 70		
Merdbudge 63 115		
19757 16396 600340 1 2-1		
25 1 25 2 5 5 7 1 2 5 2 5 5 5 5 5 5 5 5 5 5 5 5 5 5 5 5		

[Connecticut State Archives, RG 6, Certified Voting Records, Vol 34.] Image courtesy of the Connecticut State Library] Nov. 1884 District District Aro. 3 New London Sounty Oventy/ Thew Loondon 949 1101 39 102-1 201 127 1 8 Mouvich 2214 141442 83 112 169 1 4 anterbury 145 132 2 Colchester 311 243 81 40 3 Bast Lyme 185 146 Castford 100 88 8 Franklin 82 54 Nampton 102 62 1 Drisword 278 160 30 5 Killingly 698 383 16 14 Groton Claimfield 427252 553 564 25 48 Solbanon 264 116 1 12 175 76 26 Loedyard 150 116 2 Sylnam 487 296 715 Lisbon Scytland 83 52 4 3 60 78 1 Sterling 100 98 3 8 Lagre 125 104 10 Montville 269 242 8 4 Shompson 343 144 1 14 north Stonington 264 166 6 Windham 788 602 1 34 Woodstock 359 165 15 Ola Lyone 119 146 Preston 281 315 3 4 4131268639143 Salem 66 54 Sprague 135 98 37 Storington 403 680 650 Voluntoun 139 56 17 1 Haterford. 204 286 17 7469 6572216378 11700 9258255521

Left of supplied in the suppli	[Connecticut State Archives, RG 6, Certified Voting Records, Vol 34.] Image courtesy of the Connecticut State Library]
Nov 1884 9 11 11 11 11 11 11 11 11 11 11 11 11 1	Nov. 1884.
Mistrice & State of S	District 3 3 8 8 8 8
Mo H.	North & Barrier
Fairfield & Stylle 1994	Titellies & State For
County	Lounty.
Bridge port 3745 3306 56 52 1 1	Litehfuer 409306 9
Farificial 401 403 20	Parkhamster 138 160 11 2
Pethel 302 381 7 6	Gethlehem 70 102
Prookfield 140 119	Triagewater 122 41 2
Danburg 1456 1348 56 82	Ranaan 155 118 11
Darien 200218 1	Polebrook) 113 106 6
Easton 120 134 3	Cornwall 221 125 12
Greenwich 808 804 12 3	Hoshen 111 92 18
Huntington 301 364 1 13	Hawinton 47 138 15
Mondo 116 150 10	Kent 195 147 6
New Canaan 262310 214	Mous . 86 64 H
New Fairfield 106 79 2	new Haufon 237 329 16
	Men Milfon 581 392 10
Norwalk 1319 1603 29 144 1	North Canaan 214 126 28
Ceading 139 184 2	norfold 113 184 13
199310 1 1	Bymouth 235 230 11 7
Speiman 78 112 4	Rolowy 126 116 1
Stamford 11741190 922	Dalisburg 491 295 3 1 Shaw 324 224
Stratford 45/540 2 6	Thomaston 239 432-15 18
Trumbull 179 158 17	Forington 283 635 4 2
Weston 110 95 1 West-port 437273 9 4 2	Marien 47 88 1
West-front 437273 9 4 2 Willow 198210 5	Mashrigton 214 184 6
	Matertown 185 346 3
12789125B 190 400 1 1 2 54 37 5790 108 202 18521 18373298 602	Winchester 573 635 65 25
	: Woodbury, 175 242-426
	57375790108202 7 2

[Connecticut State Archives, RG 6, Certified Voting Records, Vol 34.] We the undersigned having canvaised the Returne of the presiding officers of the Clective meetings in Nowns Districted of This State hereby declaw the following hamed person Selected months " 2 Scharles I. Mochece" " 3 John J. Wait " 4 Edward It. Seymour. Develop Secretary of State
Alfred Repodrich Treasurer

AMUKANOW Comptroller

Acov 1886. Office of the State	Mov 1886 District No. 1.
Martford Oo.	Tolland lo.
Nactford 41844495720115	Folland 116 142 8
Avon 108 111 8 7	Andover 55 58 5
Berlin 214 268 232	Bolton 51 67 6
Bloomfield 138 187 16 1	Columbia 80 83 3
Bristol 628 667 158	Coventry 180 202 30
Burlington 92 141 4	Ellington 115 161 1 12
Canton 273 241 14	Nebron 143 99 9
East Granby 82 95 1	Mansfield 197 123 29
Cast Harrford 375 379 15 2	· Somers 152 113 4
East Mindsor 252 279 18 10	Stafford 301 368 55
Infield 609 455 158	10 nion 38 47 9
Jamington 347 311 17 3	Vernon 676 517 97 81
Glastonbury 387 398 422	Willington 11659 10
Granby 197 150 2	2240203998261
Hartland 78 74 2	
Manchester 546 479 29 68 1	
Marlborough 41 37 2	
Mew Butain 1217 16.88 5700	
Everyton 98 88 5	
Hainville 210 199 31	
Rocky Hill 93 139 15	
Simsbury 215 186 226	
Southington 541 536 7953	
South Mendsor 162-187 12 Suffield 352-255 22	
Mest Hartford 215 - 82 4	
Wethershield 2115 11C 12	
Windley 277 332 720	
Methersfield 215 719 3 Mindsor Locks 162 281 211	
12308 12859280727 4 2 1 1	
	[Connecticut State Archives, RG 6, Certified Voting Records, Vol 34.]
	Image courtesy of the Connecticut State Library]

3 7.8 3	1 6 3 1
3 3 3 3 3 3	A ignal Signal S
Nov. 1886 & 8 30 5	Nov 1886 Signification
District 3 3 3 3 3	District & S. S.
No. 2 3 3 8 3 3	no 2. 3 3 3 3 3
En la	22 12 84 89
New Havenbo	Middlesex Co.
New Havery 5255 7090 457 326 12	Middletown 880 102480 73
Beacon Halls 43 31 35	Maddam 229 261 20
Berhany 24 90 3 4	Chatham 172 209 41
Granfold 295 378 23 8	Ohester 157 95 26
Cheshero 196 220 23	Olinton 170 139 20
Derby 1339 1111 10253	Cromwell 170 172 2
East Staven 115-106 12	Durham 111 97 7
Guilford 315 220 656	East Naddam 316 176 20 19
Manden 288 267 419	Esset 244 234 37
Madison 198 95 6	Widdlefield 106 46 1836
Mériden 1620 1791 306 180	Old Saybrook 139 106 6
Milford 327 413 220	Postland 354 224 219
Mulford 327 413 220 Mangatuek 223 239 386 12	Saybrook , 187 78 24
North Branford 107 78	West brook 106 65 16
North Spaven 145 81 358	33923022-120363
Orange 372 323 2227	
Oxford 80 1/3 9	
Rospect 65 39 3	
Deymour 244 283 9 42	
Southbury 152 125	
Halling ford 393 508 32	
Waterbury, 1986 1989 17272	
Welcott 59 36	
Nordbridge 98 59 1 9	
1401015708152997312	
	[Connecticut State Archives, RG 6, Certified Voting Records, Vol 34.] Image courtesy of the Connecticut State Library]
	inage courtesy of the conhectical state Library

	3 3 3 1 3
to some I that had be	Nove 1886 3 3 2 4 3
Nov 1886 7 3 3 3	1 0100 1000 10 1 1 1 1 1 1 1 1 1 1 1 1
District 3 1 3 3	District 3 3 3 3 3 3 3 3 3 3 3 3 3 3 3 3 3 3 3
203 3 3 3 3 3	Mag. St. A. S.
	The state of the s
New Dondon Co	Mindham Co.
New London 890 874182	Brooklyn 147 111 23
Nauvich 16821711138 7	Ashford 77 138 17
Boznah 80 64 4	Caritarbury 109 154 3
Bolchester 303 239 23 East Lynne 179 146 16	Salford 62 57 6 Bailford 83 78 11
East Lynne 179 146 16 Tranklin 70 53 3	Nampton 79 55 4
Diewold 214 204 15 3	Killingly 563 304 47 1
Groton 439 488 69	Clainfield 3 115 254 13
Schanon 181 106 38	Gronifeet 144 72-17
Sedyard 104 116 21	Outnam 379 279 32 2 6
Lighon 118 84 3	Scotland 58 4514
Syme 101 97 17	Stirling 116 69 11
Mantville 259 246 9	Skompson 231 181 9
North Stonington 219 182	Mindham 642 63879
Eld Lyme 69 136 7	Modelock 263 104 33
Theston 208 293 12 1	32582539319126
Salen 72 52 6	
Storington 545 667 88	
Voluntown 122 67 7	
Materford 185 243 83	
6108 6179 747 7 3 1	
	The state of the project of the state of the
	[Connecticut State Archives, RG 6, Certified Voting Records, Vol 34.]
	Image courtesy of the Connecticut State Library]

Mile J. Branges Suring Brush Manchester Suri	Residence of Stanford Holes of Stanford Holes of
Fairfield 60 Bridgeport 26412932412-120 Danbury 1162-125951161 Bethel 343 382 30 Broodfield 108 118 -3 Danier 184 199 5	Ditchfield Co. Ditchfield 744 362 39 1 Barkhamsted 120 134 2 9 Bethlehem 90 69 Bridgewater 42 100 3 Danaan , 88 105 18 1
Easton 119 84 4 Fairfield 322 355 15 Greenwich 752 670 11 1 1 Muntington 350 2374820 Monwe. 130 122 7 7 New Canaan 312 263 230 New Vairfield 56 104 4	Dolebrook 91 120 8 bornwall 73 211 21 Boshen 80 98 4 9 Hawinton 109 52 21 Ment 127 174 10 Morris 52 76 8 1 New Hanford 276 230 20
Newtown 189 570 2 Nowaek 1450 1210 2745 Gedding 181 128 1 Gidgefield 316 155 1 Stamford 1080 10.08 57	New Milford 344 533 18 North Canaan 119 201 2 2 North Canaan 119 201 2 2 North Canaan 119 201 2 2 Olymouth 224 175 25 26 Olymouth 110 122 1 Salisbury 250 462 4 Sharon 189 279 5
Stratford 464 369 37 39 3 Frumbull , 157 177 7 Weston 111 94 6 Westfort 264 310 11 Wilton 219 172 10 11017 10857559 695 1 1 3	Thomaston 325 168 8234 Tonington 516 341 91 Marien 52 78 2 Machington 193 181 9 Matertown 221 172 18 5 Winchester 576 622 34
	Moodbury 187 186 41 4897 5381 129387 210 12 9 [Connecticut State Archives, RG 6, Certified Voting Records, Vol 34.] Image courtesy of the Connecticut State Library]

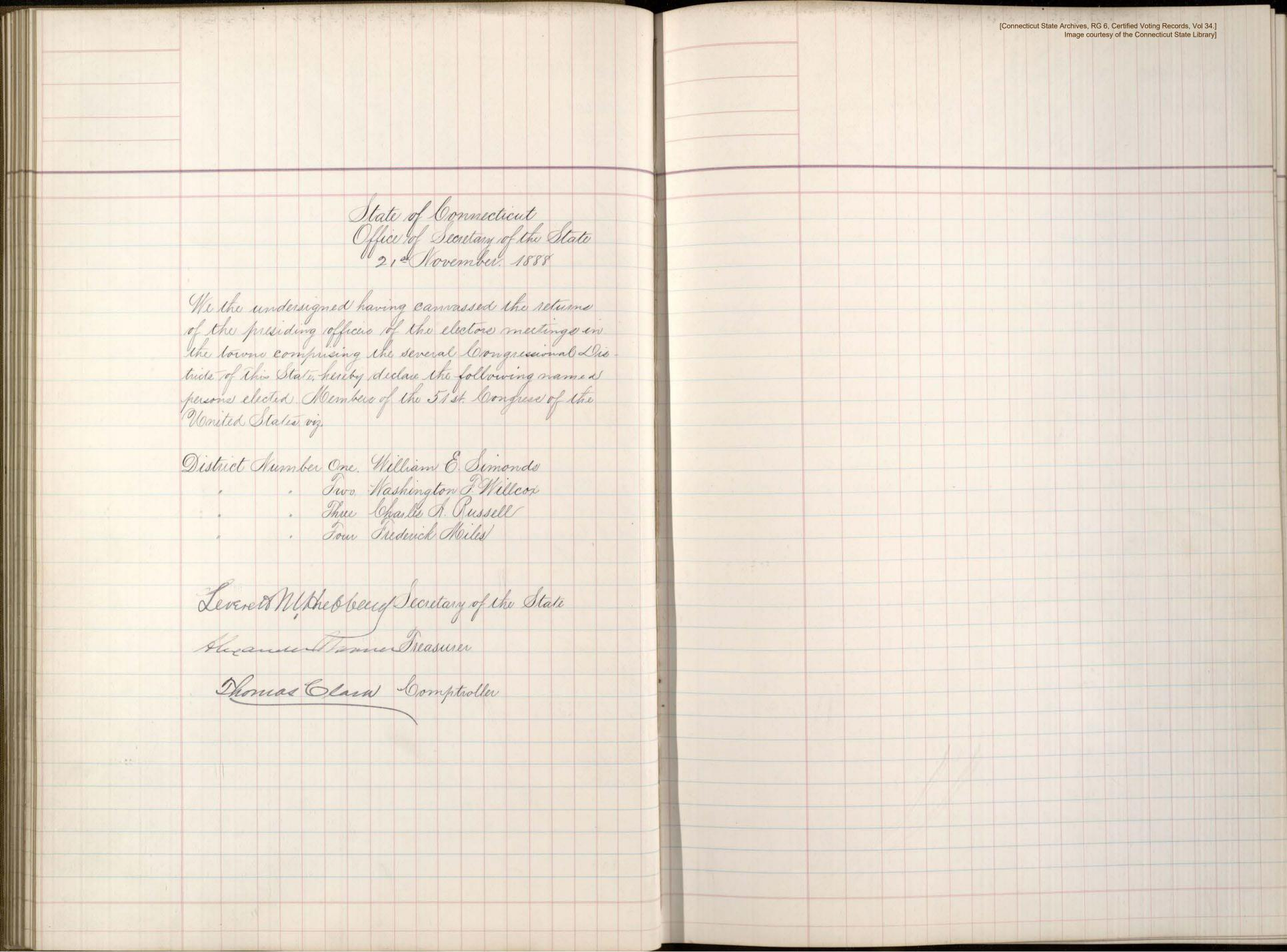
State of Connecticut Office of Secretary of State My the undersigned having canvassed the returns of the presiding officers of Compyeing the serve Congressional Districts of this State hereby declared the Gollowing named Jumen Sected Members of the 50 ch. Congress of the United States viz: Dietret Number One. Nobert J. Vance "The Carlos French" "Three Charles of Gusulle "Tour Miles J. Granger Decretary of State Valentine B. Chamberlain Freasurer LI mens on Comptroller [Connecticut State Archives, RG 6, Certified Voting Records, Vol 34.] Image courtesy of the Connecticut State Library]

[Connecticut State Archives, RG 6, Certified Voting Records, Vol 34.] Nov. 1888 Nov 1888 District District Tolland Co. Martford Co. hallord, Tolland 136 129 13 31157 5706 131 16 Andover 62 51 2 avole. 119 137 5 57 64 4 Dulin Sollow 144 285 22 1 dumbia Sloomfuld 86 92 6 150 202 10 Dustol coventry 232 213 18 747 756 65 Sulington Ellington 185 176 18 100 163 4 Nebeon 148 108 14 Carton 316 243 8 Mansfield 254 135 28 Fast Granby 87 110 2 Cast Startford 496 416 15 1 Somes 146 125 13 Cat Windsor 324 309 8 Stafford 412 430 49 Union Consuld 60 52 9 714 549 71 Tamington 333 347 13 anow 832 762 43 Glaston burg Willington 135 73 5 442 451 24 4 Tranks 1 2725 2430 224 196 149 12 Natidad 95 71 3 Hancheder 778 555 58 1 Parlborough 36 51 2 Hew Britain 1687 1908 118 3 navington 100 98 6 Stainville 272 190 30 Rocky Hill 116 131 2 Simsbury 242 141 26 Douthington you 614 31 South Windsor 194 196 17 Sufulde 413 328 18 1 West Harford 281 119 2 Hubersticked 250 138 2 Mindsor Gocks 200 299 6 331 315 41 6 15830 150/2758 33 1 1 2 1 1 1 Would 15536 15 012 755 83 1 1 2 1 1 1 2725 2420 224

	[Connecticut State Archives, RG 6, Certified Voting Records, Vol 34.] Image courtesy of the Connecticut State Library]
Nov. 1888 4 2 3 3 3 3	Nov. 1888 4 4 3
District 3 4 3 1 1 1 1 1 1 1 1 1 1 1 1 1 1 1 1 1	District 3 40 8
No. 2. Bright Bright	No 2
P. 19 9 9 9 9 9 9 9 9 9 9 9 9 9 9 9 9 9 9	
New Havenbo	Moiddlesex Co.
New Haven 7881 9625272 12	Middlitown 1330 1352 61 2
Qeacon Talle 42 31 4	Maddam 260 273 3
Betharry 42 94 3	Schatham 199 221 42
Szanjold 365 474 14	Achester 176 111 27
Cheshire 226 232 20	- Clinton 227 125 10
Derby 1661 1612 47 Part Staven 121 102 4	Cromwell 334 171 2
	Dicham 114 98 10
Juilford 365 271 48	. Gast Saddamisur 249 17
Saluden 364 356 26	Oddex 314 227 25
Madison 218 148 11	Killingworth 66 144 9
Accuden 2387 2495 102 1 1	Meddlefield 122 48 23
Meddlebury 40 44 14	Old Saybrook 162 137 3
Allford 416 1140 12 3	Costland 492 371 3
Nationatuck 624 505 26	Day brook) 214 107 17
North Branford 119 95 6	Mestbrook 125 100 12
Arth Staven 284 107 53	4379 5573 244 2
(Crange 477 370 20 1	
Gold 108 113 7	
Prospect 72 36 6	
Daymour 447 235 26	
Wallingford 541 490 33	
Holoott 61. 44 3	
Trood bredge 122 64 8 1 2 1 1 7	
1 1 1 1 1 1 1 1 1 1 1 1 1 1 1 1 1 1 1	
2015 / 25-52-7	
STATE OF THE PARTY	THE STATE OF

me de la companya del companya de la companya de la companya del companya de la companya del companya de la companya de la companya de la companya de la companya del companya de la companya della companya de la companya de la companya della compa	[Connecticut State Archives, RG 6, Certified Voting Records, Vol 34.] Image courtesy of the Connecticut State Library]
Nov. 1888 9 9 9	Nov. 1888 & 2. 6 3
District 3 7 8 8	District 3 3 3
No. 3.	No. 3. 3 3 3 3
of the first	The state of the s
New Loondon Co	Windham Co.
New Loondon 1179 1306 141	Brooklyn 163 163 19
Nouvich 21662213 86	Ashford 109 120 12
Bozrah 93 120	Canterbury 112 140 13
Colchester 298 266 16	Chaplin 80 63 4
Oget Doyone 216 184 19	Eastford 90 79 8
Franklin 81 56 8	Stampton 86 67 4
Gueroold 279 262 6	Rillingly 693 474 41 Plainfield 413 302 12
Lebanon 603 616 52 Lebanon 239 130 30	Comfeet 174 78 18
Loldyard 114 140 9	Outram 531 415 28
Liebon 54 84 3	Scotland 72 46 16
Loyone 132 107 9	Sterling 117 92 10
Montville 269 302 9 2 1	Thompson 369 219 10 Windham 799 776 68 1
North Stonington 238 143 2	Windham 799 776 68 1
Old Soyane 102 158 7	Goodstock 329 163 34
Greston 274 338 12	4/36 3.197 297 1
Jalem 83 56 2	- Lu 314 2197
Sprague 84 118 5	
Stonington 683 794 89	
Waterford 240 311 46	
Materford. 240 311 46 7574 7765 331 2 1	
Minsham 4136 3197	
11710109:2	
	25
11 PM 7574 7765-851 2 1	4136 3497 297 /

mauni mauni	[Connecticut State Archives, RG 6, Certified Voting Records, Vol 34.] Image courtesy of the Connecticut State Library]
Mov. 1888 3 2 2 2 2 2 2 2 2 2 2 2 2 2 2 2 2 2	Nov. 1888 4 933 4 1
District & Bold & 3	District 9 3 3 3 3
No. 4 Coping Cop	No. 4 3 3 3 6 5
18 000 612 0 1	1 2 6 6 1 6 3
Jairfield Co.	Ditchfuld Co.
Bridgeport 4207 4829 89 27 1	Ditchfield 291 447 28
Loanbury 1936 1891 151	Carlhameted 182 124 2
Sethel 442 296 16	Bethlehem 87 68 8
Brookfield 119 128 1	Bridgewater 43 121 6
Lasin 238 249 2	Carlaan 123 130 21
Caston 138 98 5	(cylehrook) - 99 126 3
Jacofield 400 424 20	- Carninall 135 171 22
Greenwich 833 942 23	Duchen 95 184 11
Auntington 444 318 41	Marwondon 123 81 37
Mensol 126 137 6 New Canaan 316 266 31	School 160 161 12
New Rainfield 70 95 3	Maris 58 97 6 New Harford 311 234 13
Newtown 215 613 5	New Milford 466 608 10
Nouvalk) 1952 1580 128	Narxogk 206 97 15
Redding 193 133 2	Nouth Canaan 162 219 6
Ridgefiller 311 190 2	Mymouth 240 212 50 1
Shirinan 108 78 3	Roybury 120 181 3
Stanford 1517 1475 60	Salieberry 339 413 9 1
Stratford 619 1511 17	Shawer 242 306 6
Trumbull 152 174 8	Throneston 1134 268 25 1
Weston 116 82 9	Journalon 665 412 33
Westport 301 476 12	Hanin 77 51 3
Millon 213 189 10	Mashington 188 201 KB
149651517464427 1 1	Watertown 257 215 21
1496 5 899 4 499 29 1 1 1	Ninchester 719 633 42
7. 510 2.00 11	Moodberry 246 185 41
	6038 5803 447 / /
Newport of Secretary	TAY IN THE PARTY OF THE PARTY O
28 4 6 3 209 7 7.	



		and the same of th		norde if	[Connecticut State Archives, RG 6, Certified Voting Records, Vol 34.] Image courtesy of the Connecticut State Library]
	Nov. 1890	The state of the s	Nov. 1890. District	10. 150.	
	District		District	all c	
	No. 1.	13 2 2 1 3 3 3 3 3 3 3 3 3 3 3 3 3 3 3 3	No 1.	hillie	
	Mariford Co.	26 2 2 2 2 2 2 2 2 2 2 2 2 2 2 2 2 2 2	Tolland Co.	11 0	
	11/1/2	WARE COM. 44	Tolland	112 129 10	
		101 143 1	Andover	52 41 5	
	200	246 243 14	Bolton	44 62 10	
	(2)	147 160 16	Columbia	83. 86 6	
	7:77:	749 741 40 1	Coventry	176 198 18	
	10	95 133 3	Ellington '	101 17511	
		301 220 10	debion	132 85 7	
	East Granly	83 91 1	Mansfield	169 162 18	
	Cast-Hartford	372 438 12	Somew	160 108 6	
	East Mindson	281 276 15	daford	378 37237	
Ш.	Enfield	382 303 44	Whion	45 45 6	
Ш	Jamineton_	307 320 10	Vernon	701 793 36	
Ш	Fig. 1	425 32227	Millington	116 66 6	
Ш	Granby	184 111 10		2269 2322 175	
	Nattand	75 59 1			
		672 494 44 111	The state of the s		
	Marlborough	39 40 3			
	7.	1467 1840 85 1 44	-		
		88 93 7			
		218 206 20			
		83 130 1			
		240 125 17			
	Douthington	585 547 37			
	Quette It indso.				
	Duffeld				
	Mest Sayford				
i	Helhersweid	262-126			
	Thindso Docks	026 276 33			
		1318913873643 2 45 1 1			
Mr-					
SAL.					

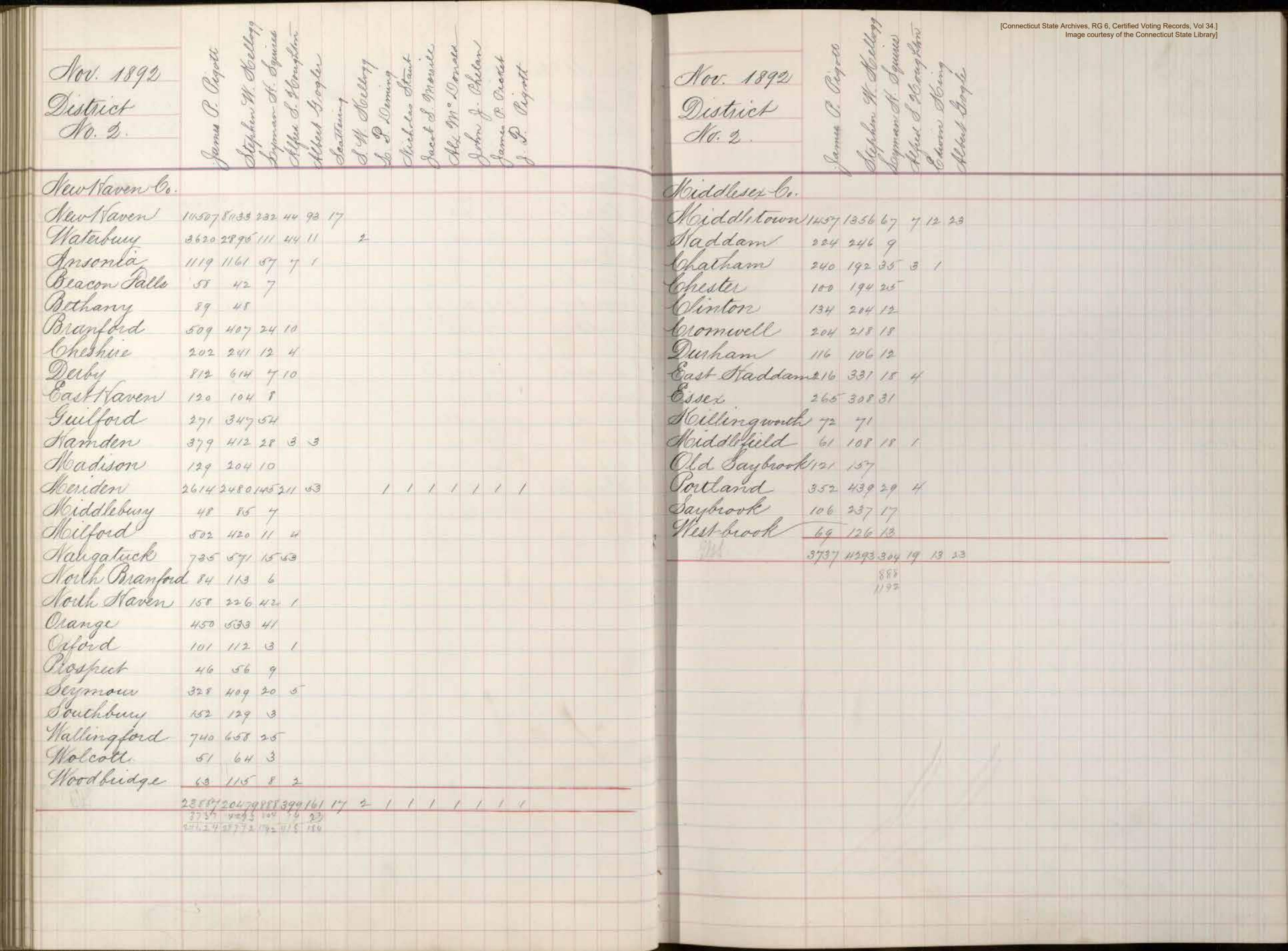
	Cox		Sand	illeop	[Connecticut State Archives, RG 6, Image courtesy	Certified Voting Records, Vol 34.] of the Connecticut State Library]
	Nov. 1890 2 3 3 3 3 3 3 3 3 3 3 3 3 3 3 3 3 3 3	Nov 1890. District No. 2.	Hou	The Many		
	District & Brand	District	h H	a deriv		
	We of the sales	No. 2.	thea	whin		
market and a	1 1/2 2 8 8	11	d	Ho la		*
	New Naven Co	Middlesex Co				
	New Staven 6366 875019415	Middletown				
	Waterbury 2124 2742 46	Staddam				
	Ansonla 949 97740			23633		
	Deacon Talls 43 32 7			8925		
	Bethany 29 87 1			111 12		
	Branford 338, 461 11	Cromwell				
	Cheshire 216 203 14	0		96 12		
	Derby 495 716 8 East Haven 111 104 7	East Staddam				
			1	238 27		
	Guilford 296 193 44	Killingworth				
	Starnden 316 310 18	Middlefield	102	57 19		
	Madison 189 113 7	Old Saybrook				
	Menden 1935 2502 130			225/0		
	Middlebury 63 42 13			88 15		
W-	Milford 379 443 9			- 42 18		
	Nangatuck 370 640 32		3643	3 3 2 5 7 25 5		
	North Branford 106 76 8		1.30			
	North Naven 213 124 38		* 1			
	Orange 436 399 19 1					
	Oxford 99 88 3	-				
	Grospect 51 39 8	The state of the s				
-	Seymour 356 263 28					
111	Southbury 123 118 2					
200	Wallingford 44259718					
	Wolcott 50 35-1					
	Moodbridge 99 648					
	16193 20116 414 15 1					
			100			
		A PARTIE LA				
		THE REAL PROPERTY.				
	A SECOND CONTRACTOR OF SECOND					

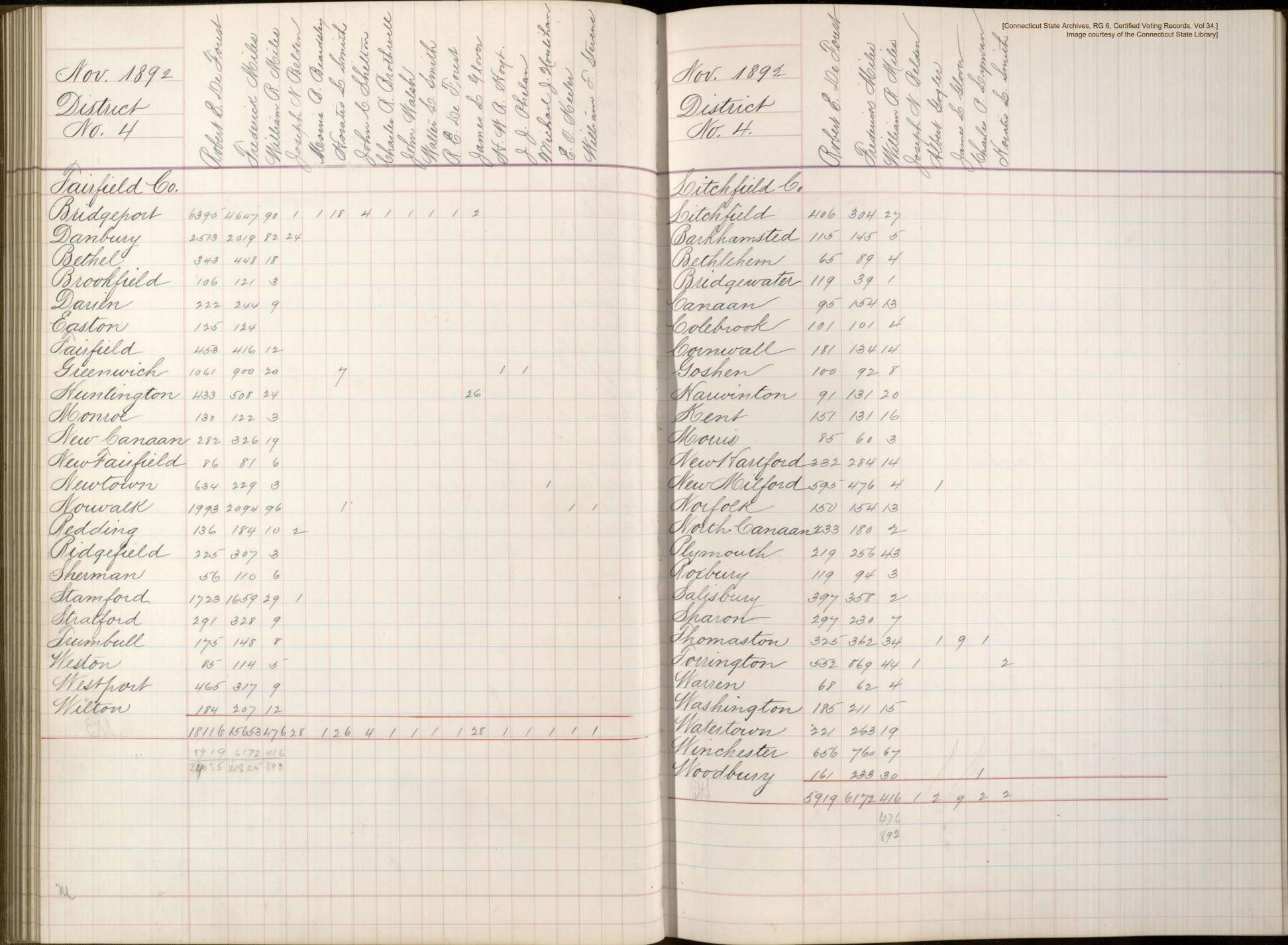
The second secon	[Connecticut State Archives, RG 6, Certified Voting Records, Vol 34.] Image courtesy of the Connecticut State Library]
Nov. 1890 3 3 3	Nov. 1890 3 33
1 3 3 3 3 3 3 3 3 3 3 3 3 3 3 3 3 3 3 3	
District 3 man	District of the state of the st
11 010, 0, 3 gggs	010.0. July 2 2 3
A la	Windham Co.
New Dondon Co.	
New Dondon 1140 1073 107 2	Brooklyn 153 150 18 Ashford 98 125 4
Rowich 2085 2025 61 Boznah 88 106 4	
Colchester 294 271 11	Canterbury 88 133 18 Ishaplin 58 63 4
East Dyne 211 172 22	Eastford 85 59 7
Tranklin 67 53 5	Kampton 85 70 5
Griswold 251 242 7	Killingly 547 371 29
Groton 494 516 40	Clainfield 399 271 4
Debanos 193 128 30	Tomfiet 132 61 8
Loedyard 103 119 6	Julnam 511 332 12
Lisbon 41 58 3.	Scotland 72 43 7
Darme 104 85 3	Sterling 114 96 6
Montville 246 268 4	Thompson 287 176 6 1
North Stonington 212 126 3	Mindham 751 733 80
Old Dyme 120 116 4	Woodstock 293 105 17
Cheston 274 290 7	3673 2788 225 1
Salem 76 53 3	
Sprague 63 81 9	
Stoninaton 502 631 96	
Voluntown 106 84	
Waterford 198 264 45	
6868 6761 470 2	

Jackel de. (B) hadaphart sourgegey 1 1 Lichild Co. 1 12 13 14 15 16 16 16 16 16 16 17 17	Aov. 1890 District No. 4	Padenik Wiles Potest E. De Galdwin Lyanam D. Baldwin Robert B. Clarkon Rosa C. Woulding Got. De Frest	[Connecticut State Archives, RG 6, Certified Voting Records, Vol 34.] Image courtesy of the Connecticut State Library] Alov, 1890 Quitaich Alov, 4890 Alov, 48
	Bridgeport Danbury Bethel Brookfield Dasien Easton Fairfield Greenwich Mentington Moonroe Mew Gairfield Mewtown Mowalk Pedding Ridgefield Sherman Stamford Stanford Stanford Mestford Mestford Mestford	1652 1796111 H31 257 9 90 129 2 230 204 123 112 4 314 338 13 719 749 29 393 266 35 101 132 5 101 132 5 102 188 23 21 83 83 3 192 622 3 1635 1570 70 170 127 3 290 167 111 60 6 1330 1403 44 281 221 107 163 4 98 80 3 191 352 5 179 167 8	Buthlehm 89 55 8 Budgewater 41 98 2 Canaan 128 101 12 Colebrook 93 97 4 Cornwall 122 138 16 Soshen 80 90 5 Nauwinton 112 76 15 Nemk 146 130 11 Morris 51 93 1 Lew Halford 389 523 5 Norfolk 147 120 11 North Canaan 146 183 2 Clymouth 198 189 44 North Canaan 146 183 2 Sharort 198 271 3 Shornaston 311 300 26 Sowington 692 448 24 Narch 51 70 3

[Connecticut State Archives, RG 6, Certified Voting Records, Vol 34.] Image courtesy of the Connecticut State Library] State of Connecticut Office of Secretary We the undersigned having carrassed the returns of the presiding officers of the electors meetings in the Town comprising the several Congressional Districts of this State, hereby declare the following named persons elected Members of the 52 nd Congress of the Vonited States Soewis Sperry, Washington & Willcox. District No. 1. Charles of Russell! Robert E. De Forest A. Jay Walsh, Secretary Throsolomy Treasum holothight Competedler

The state of the s	[Connecticut State Archives, RG 6, Certified Voting Records, Vol 34.] Image courtesy of the Connecticut State Library]
Nov. 1892 3 8 3 8 8 3 8 8 3 8 8 3 8 8 3 8 8 8 8	Nov. 1892 3 3 3 3
	District 3
District District	No. 1.
1 40 1 4 1 4 1 4 1 4 1 1 1 1 1 1 1 1 1 1	La di Talia
Startford Co	Tolland br
Harlford 6571.536418852 46 2 1	Tolland 148 109 9
Avon 146 122 45	Andover 41 65 2
Berlin 297 286 18	- Bolton 42 49 8
Bloomfield 190 125 8	Columbia 81 88 6
Bristol 893 843 59 64 2	Soventry 229 217 16
Burlington 166 90 1 4	Ellington 177 159 8 3
Ganton 266 304 20	Albron 93 135 1
East Granby 93 98	Mansfield 189 206 29
East Hartford 515 509 15 32	Domers 133 169 5
Gast Windson 293 343 14	Stafford 460 438 17
Explied 552 707 55 1 1	Whiom 59 46 3"
Farmington 362 329 12 17 2 1	Olmon 830 860 42 45
Glastonbury 373 43426 8	Willington 73 117 6 1
Granby 135 191 14	2583 2638 184 1 48
Martland 63 92 2	100.0
Manchester 579 879 57 35 Martborough 60 39 3	
Mewington 106 90 8	
Elainville 208 257 25	
Grocky Hill 121 112 6	
Simsbury 160 260 22	
Louthington 614 687 38 2	
South Windsor 199 211 13 2	
Suffield 317 467 14 1	
West Hantond 125 281 18 1	
Wetherfuld 149 284 3	
Minder 330 388 34 1 Minden Loveke 334 216 5 1	
16483 15848 868 221 60 2 1 1 2 1 2	
1906I MET DEMANDED 198	





[Connecticut State Archives, RG 6, Certified Voting Records, Vol 34.] State of Connecticut Office of the Secretary We the undersigned having canvassed the returne in the lower comprising the several Congressional Districts of this State, hereby declare the following manner forward elected Representatives in the 53 rd. Congress of the Worited States District Number 1. Dewis Sperry 2 James P. Pigott 3 Charles A. Russell 4 Robert E. De Forest Blow New J Treasurer Pricholas Stant Comptroller